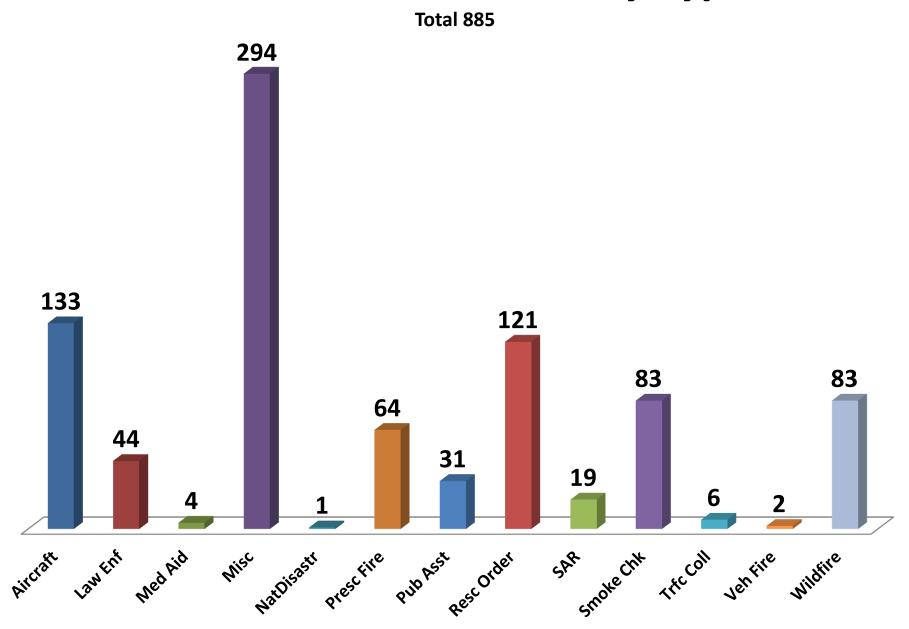
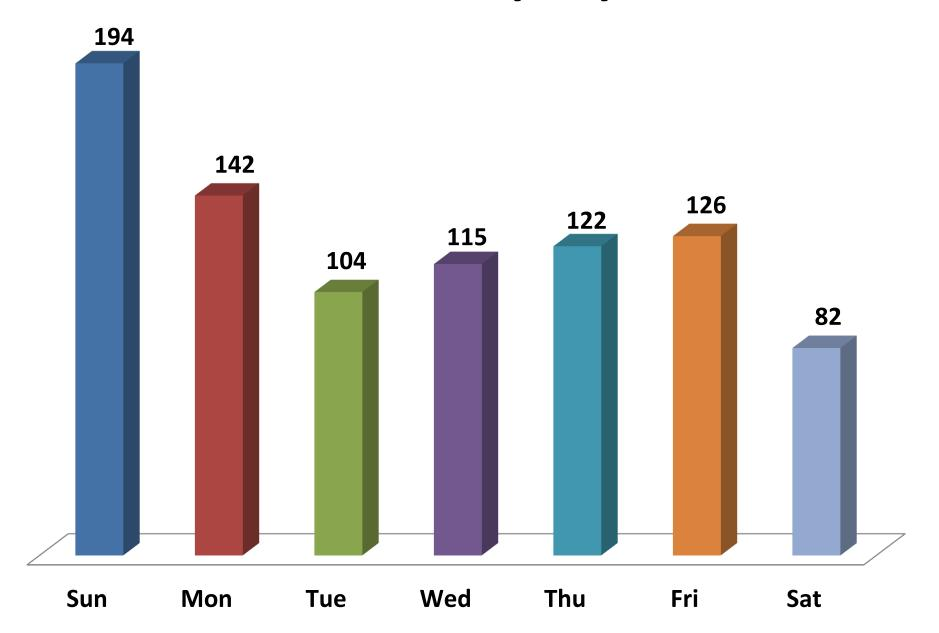


The 2014 FTC season was wetter than normal which reduced the zone's fire activity and acres burned. While the zone saw a decrease in local activity with no Team or Heavy Aircraft/SEAT mobilization; FTC was still busy providing support to the Regional and National mobilization effort with Overhead, Engines, Crews and Aircraft. FTC used every opportunity to bring in trainees to work on Dispatch Task Book positions and accomplished signing off several RADO, EDRC and EDSD's and working on IADP and ACDP for others. FTC's goal is to continue to improve the militia pool of qualified Dispatch personnel in the zone by continuing to work with trainees on Task Books.

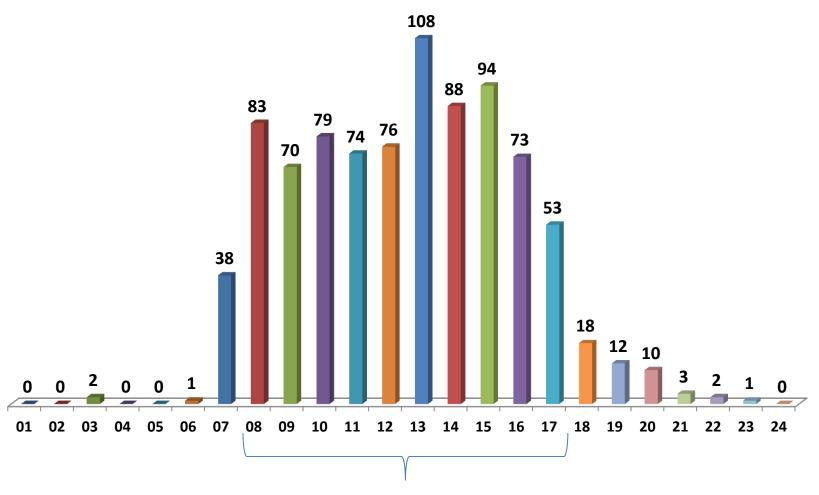
OF All FTC Incidents by Type



of All Incidents by Day of Week

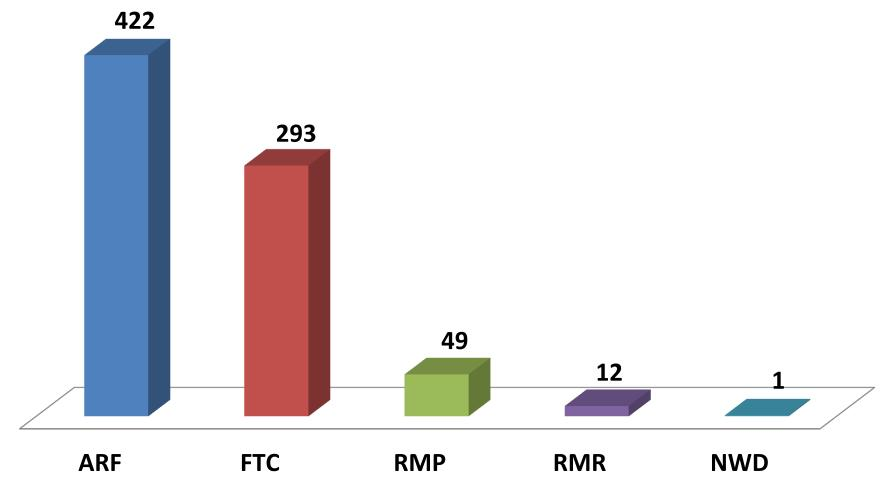


Total # of Incidents by Time of Day



PRIMARY STAFFING HOURS

Total # of Incidents by Fed. Agency



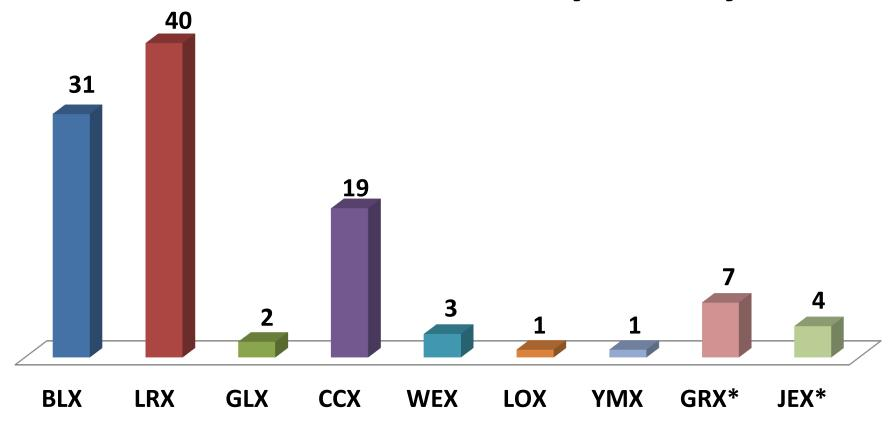
Fort Collins Zone Cooperating Federal Agencies

ARF ARAPAHO-ROOSEVELT NF & PAWNEE NG (USFS)
FTC FORT COLLINS INTERAGENCY DISPATCH CENTER
RMP ROCKY MOUNTAIN NP (NPS)

RMR ROCKY MOUNTAIN ARSENAL (FWS)

NWD NORTHWEST DISTRICT (BLM)

Total # of Incidents by County

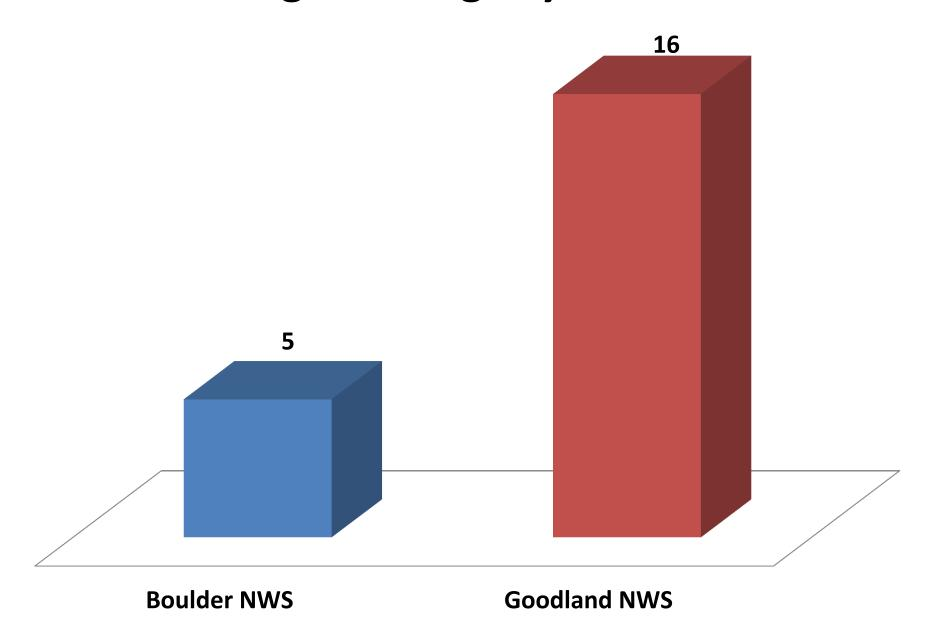


Fort Collins Zone Cooperating Counties

BLX	BOULDER COUNTY	LOX	LOGAN COUNTY
LRX	LARIMER COUNTY	YMX	YUMA COUNTY
GLX	GILPIN COUNTY	GRX	GRAND COUNTY*
CCX	CLEAR CREEK COUNTY	JEX	JEFFERSON COUNTY*
WEX	WELD COUNTY	*	Coop. counties to our Dispatch r

Coop. counties to our Dispatch neighbors

Red Flag Warnings by NWS Office



2014 FTC ZONE TOTAL

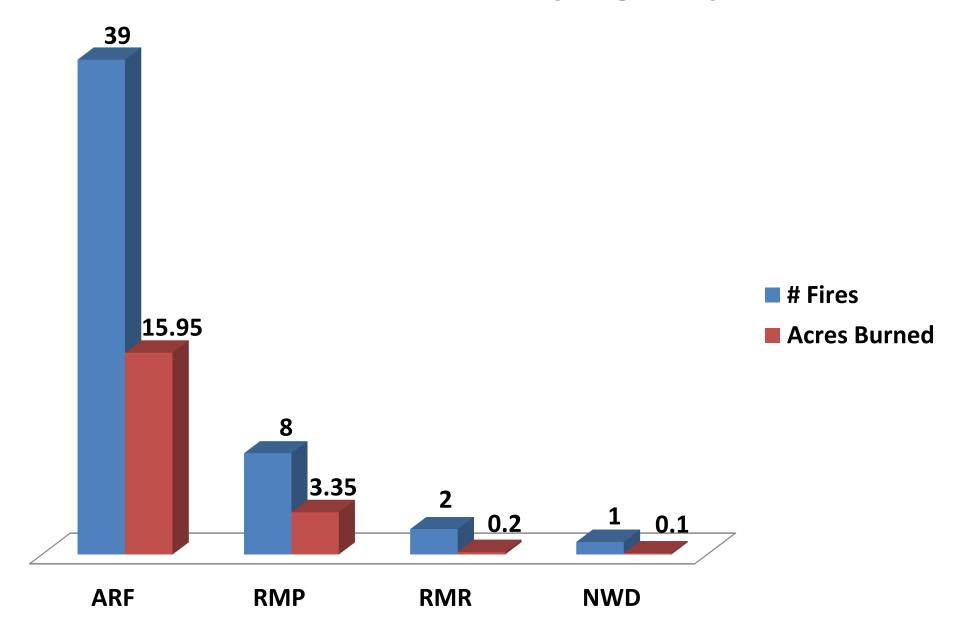
78 FIRES 2,528 ACRES

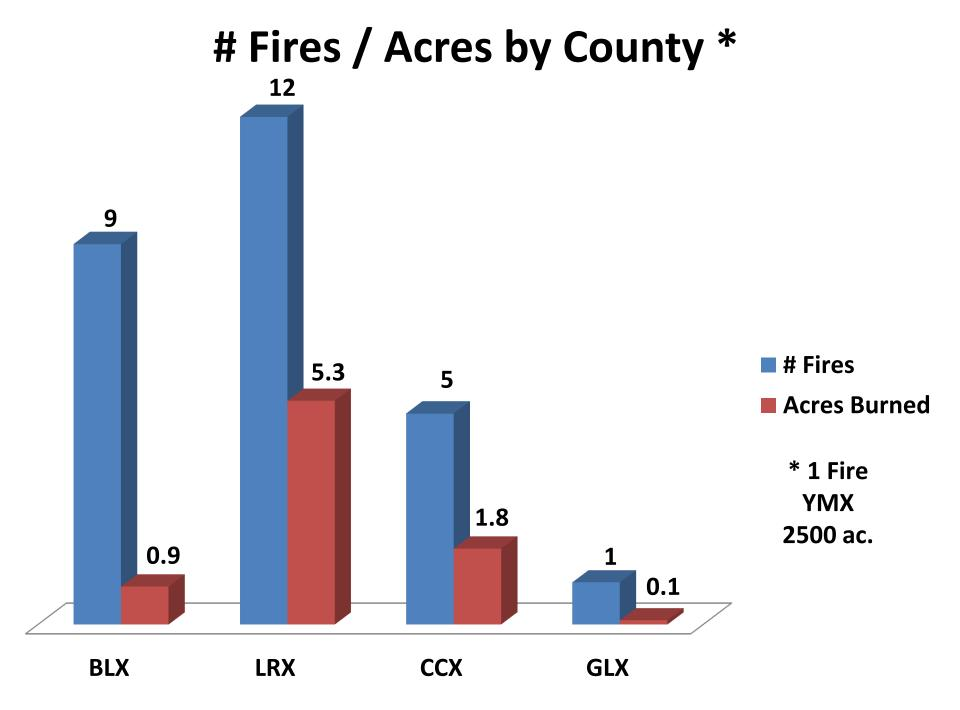
	AGENCY/STATE	HUI	JMAN LIGHTNING		TOTAL		CAUSE	
UNIT	(REGION)	FIRES	ACRES	FIRES	ACRES	FIRES	ACRES	UNKNOWN
ARF	FS (R2)	30	9.25	8	6.6	39	15.95	1
RMP	NPS (IMR)	4	1.3	4	2.05	8	3.35	
RMR	FWS (R6)	2	0.2	-	-	2	0.2	
NWD	BLM/CO					1	0.1	1
BLX	COUNTY/CO					9	0.9	4
LRX	COUNTY/CO					12	5.3	
CCX	COUNTY/CO	2	1.5	3	0.3	5	1.8	
GLX	COUNTY/CO	1	0.1	-	-	1	0.1	
YMX	COUNTY/CO	1	2500	-	-	1	2500	

PREVIOUS 5 YRS 2009-2013

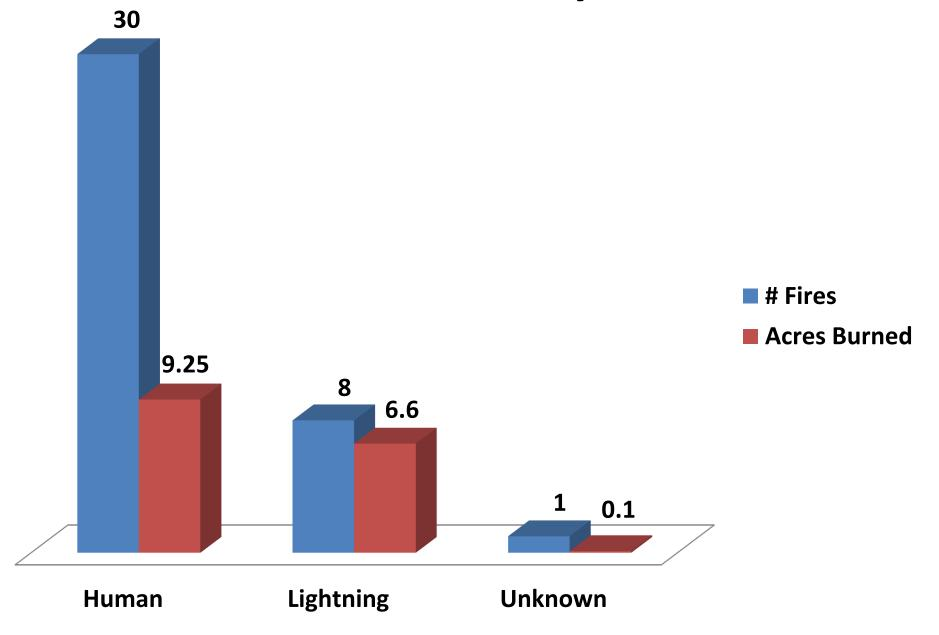
	FIRES	ACRES
2013	84	2,520
2012	128	160,767
2011	122	4,799
2010	117	13,521
2009	95	15,018
5 YR. AVG.	109 FIRES	39,271 ACRES

Fires / Acres by Agency

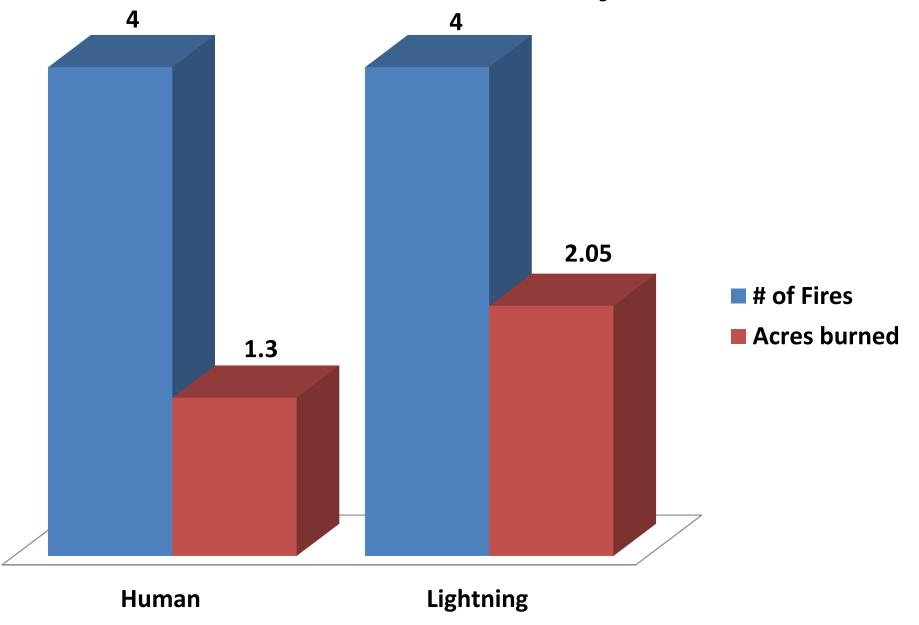




ARF Fires / Acres by Cause

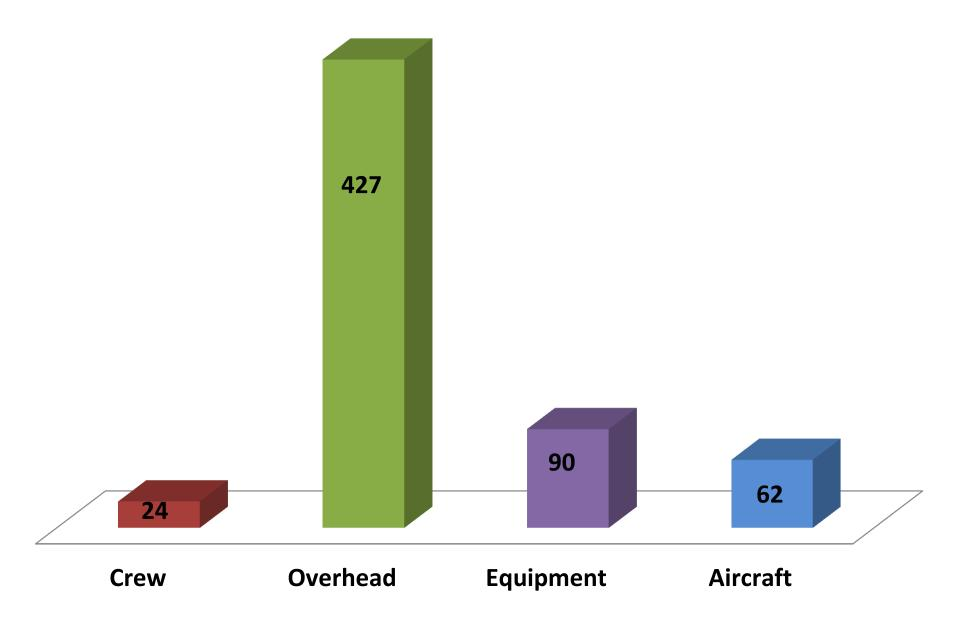


RMP Fires and Acres by Cause

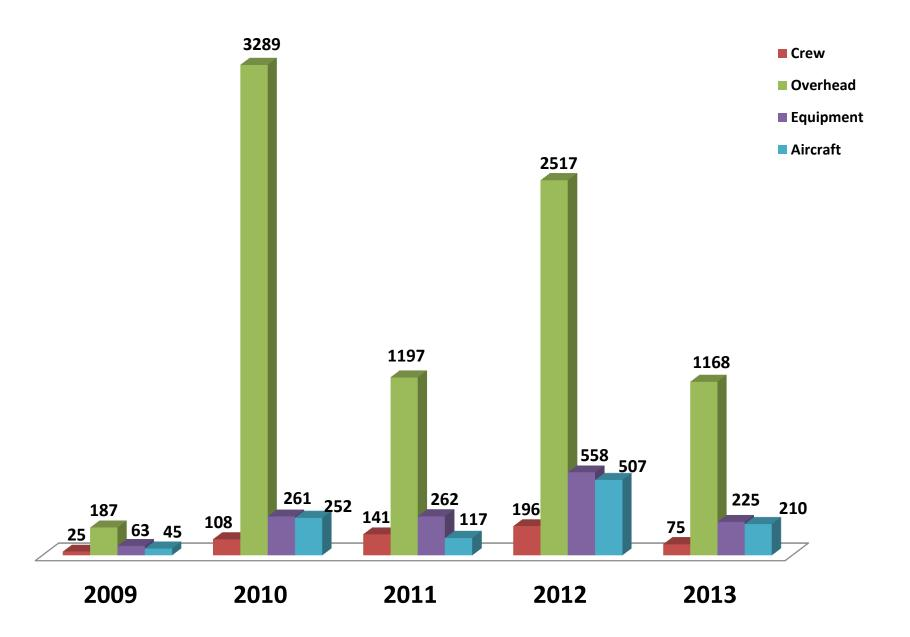


RESOURCE ORDERS 2014

Total # Requests by Catalog

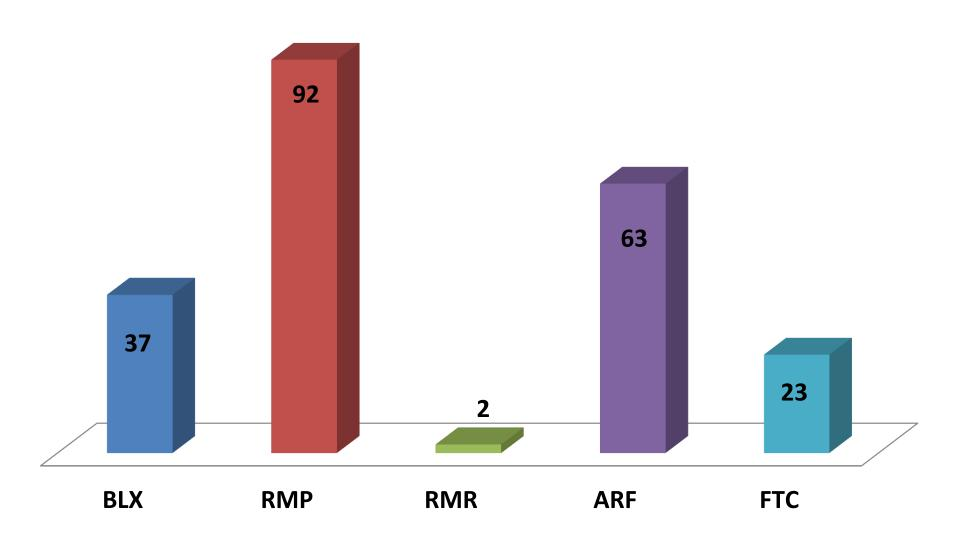


5 Year Request Average Crews-109, Overhead-1671, Equipment-274, Aircraft-226



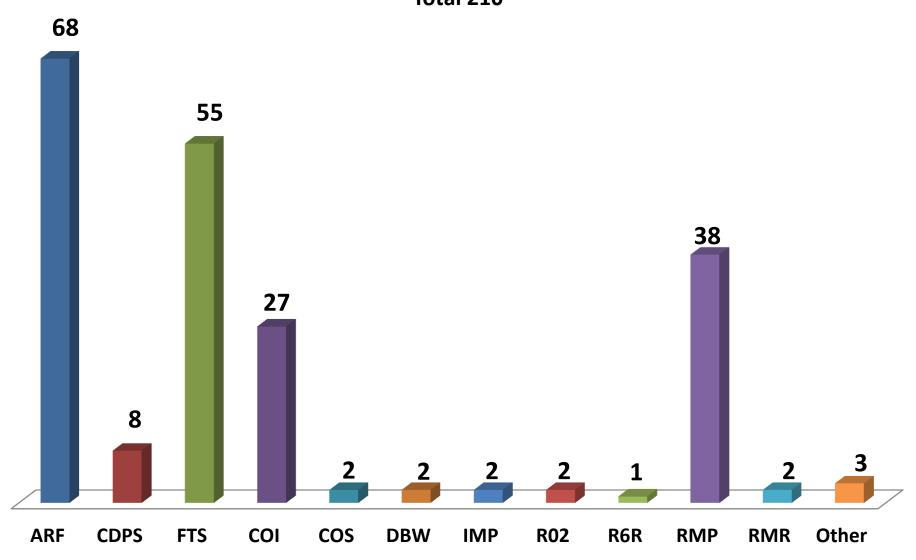
Overhead Requests in Zone by Agency

TOTAL 217

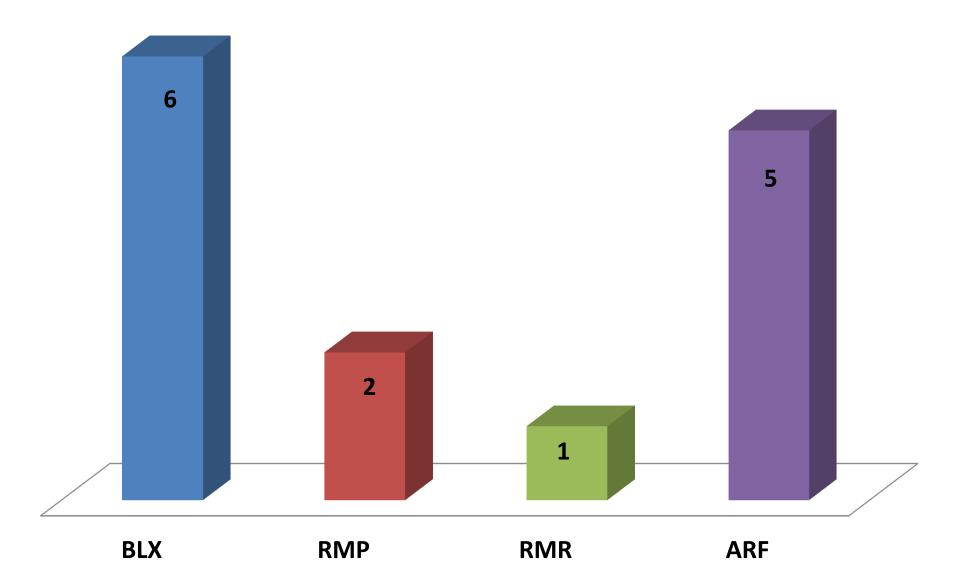


Overhead Requests for Out of Zone by Agency

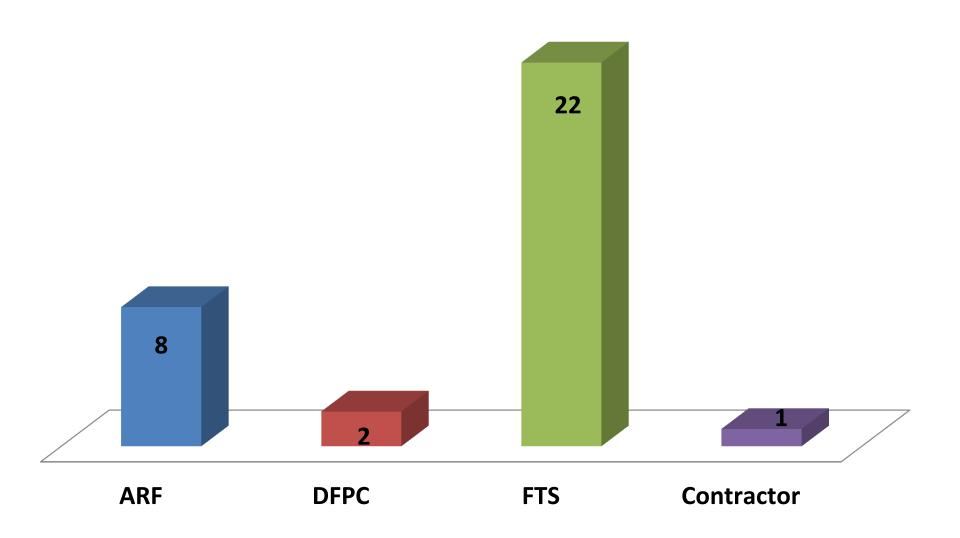
Total 210



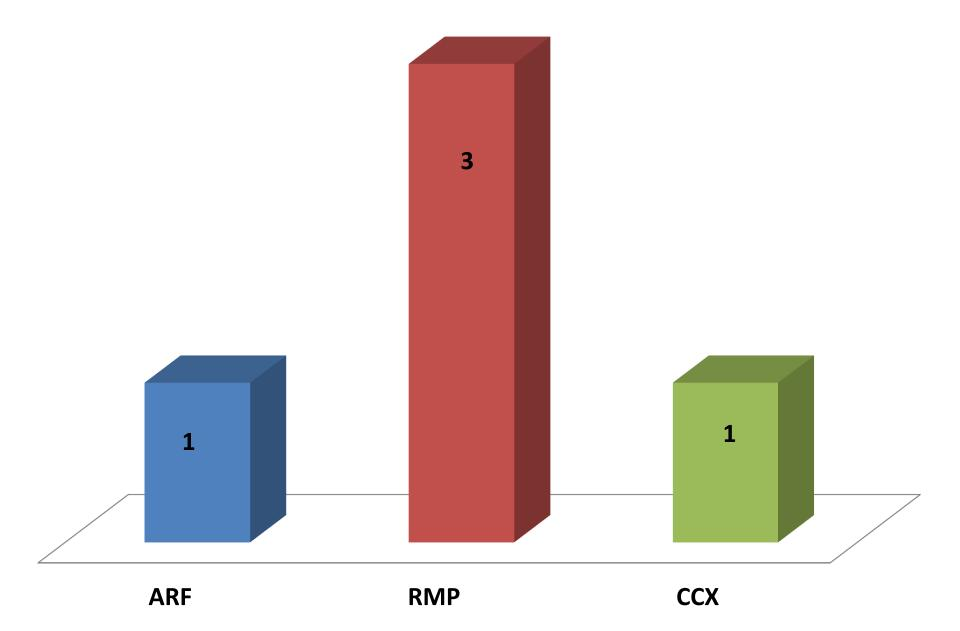
Engine/WT Requests in Zone by Agency



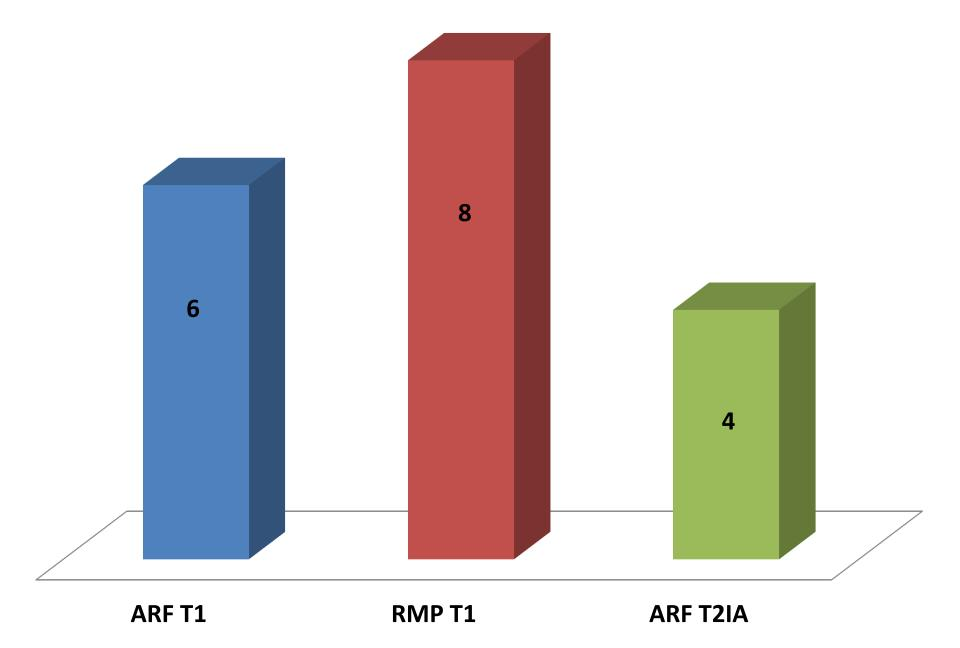
Engine/WT Requests Out of Zone by Agency



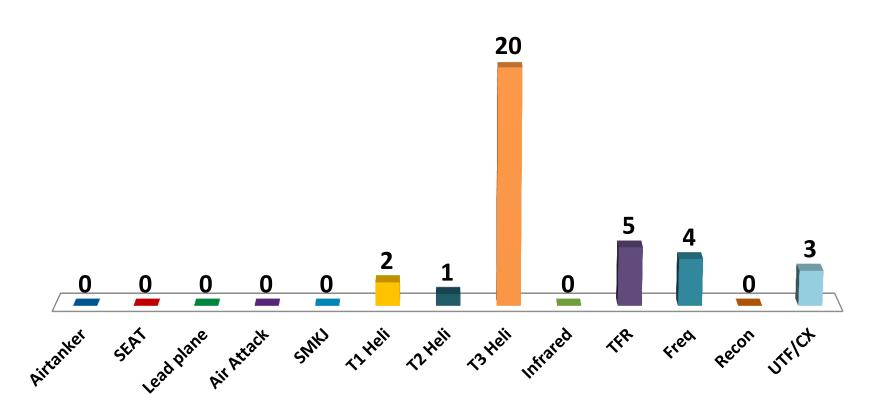
Crew Use in Zone by Agency



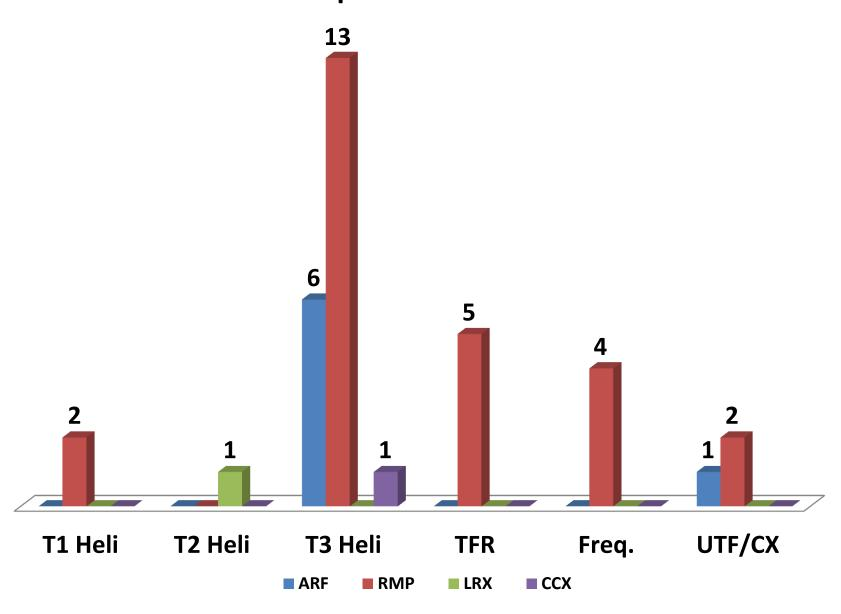
Crew Requests Out of Zone by Agency



AIRCRAFT IN ZONE 2014 35 Requests from 21 Incidents

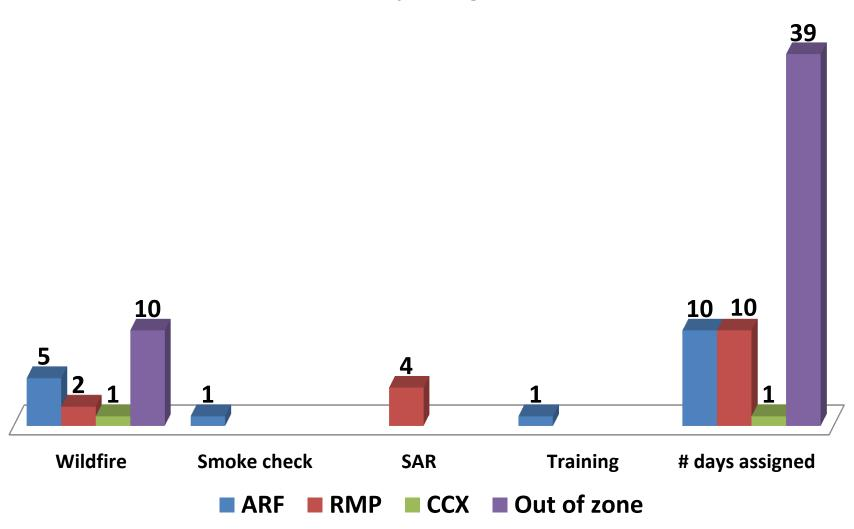


AIRCRAFT REQUESTS IN ZONE BY AGENCY 35 requests from 21 Incidents



Helicopter N718MD Use

24 Total Incidents60 Days Assigned



2014 Jeffco AIR TANKER BASE TOTALS

sorties for 23,756 gallons of retardant

